



Agenda

1 Study Purpose and Scope 5 Re

5 Recommended Projects

2 Study Timeline

6 Operational Improvement

3 Safety Analysis

7 Project Priority

4 Operational Analysis

8 Questions

© Arcadis 2023 26 June 2023



Study Purpose and Scope

- The Study corridor covers Panola Road from Minola Drive / Fairington Road to Browns Mill Road (2.2 miles)
- Identify safety and operational issues along the corridor
- Recommend improvements to address the issues identified
- Develop conceptual plans for each improvement
- Estimate the Benefit / Cost ratio for each improvement
- Recommend project priority based on B/C
- Incorporate bicycle plans from Stonecrest Transportation
 Master Plan

© Arcadis 2023 26 June 2023 3



Study Timeline

Spring 2022

Collected Traffic Counts and Crash Data

Summer - Fall 2022

 Developed Traffic Model of the corridor and finalized traffic recommendations

Winter 2022 - 2023

Developed concept layouts of recommended improvements

Spring 2023

 Held two Stakeholder meetings to review traffic results, proposed improvements and received feedback

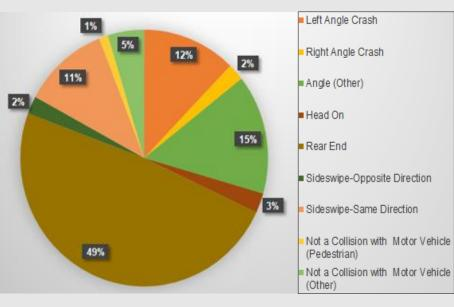
Summer 2023

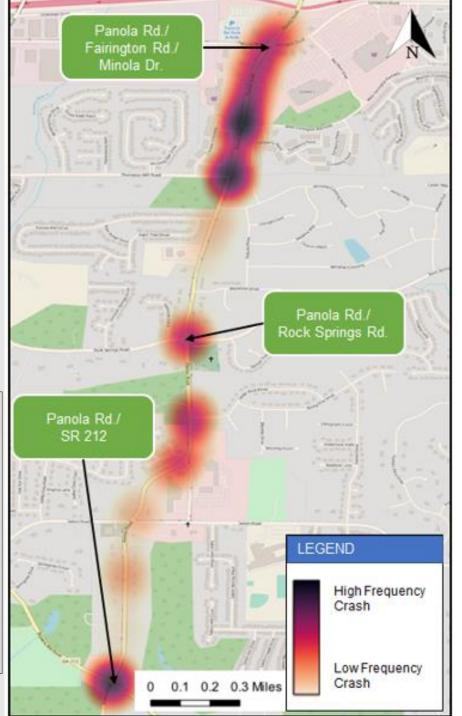
Finalize Scoping Study and Final Recommendations

9 Arcadis 2023 26 June 2023

Safety Analysis

Distribution of Crashes along Panola Road (2017 – 2021)







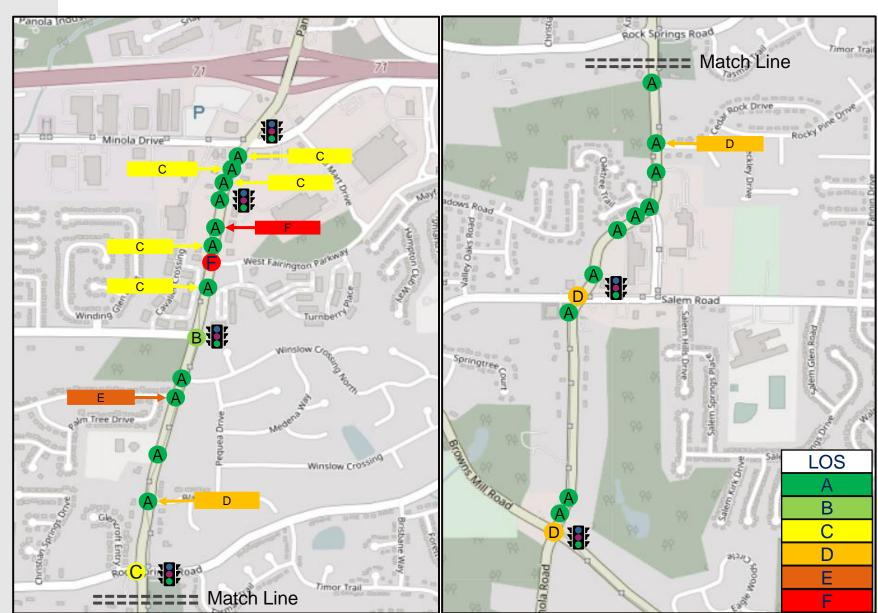
Highlights:

- High Crash Rates at:
 - Minola / Fairington to West Fairington
 - Thompson Mill Road
 - Brown's Mill / SR 212
- Medium Crash Rates at:
 - Rock Springs Road
 - Cedar Rock Drive
 - Oaktree Trail / Big Miller Grove Way
- Two fatalities during the time period:
 - Pedestrian crossing at IHOP driveway
 - Impaired driver at lane drop south of Panola Mill
- Most pedestrian crashes occur in northern section
 - 13 Crashes (1 Fatal / 12 Injury)



Operational Analysis

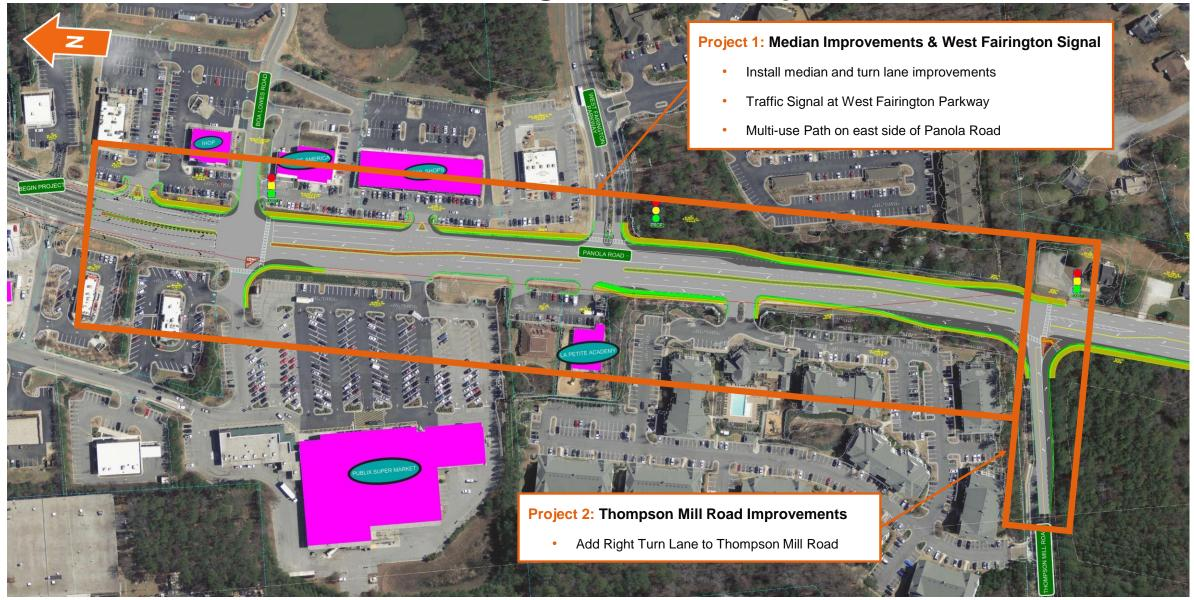
Open Year (2027) PM Level of Service (LOS) along Panola Road



© Arcadis 2023 26 June 2023 26 June 2023 26 June 2023 27 June 2023 27 June 2023 27 June 2023 28 June 2023 28

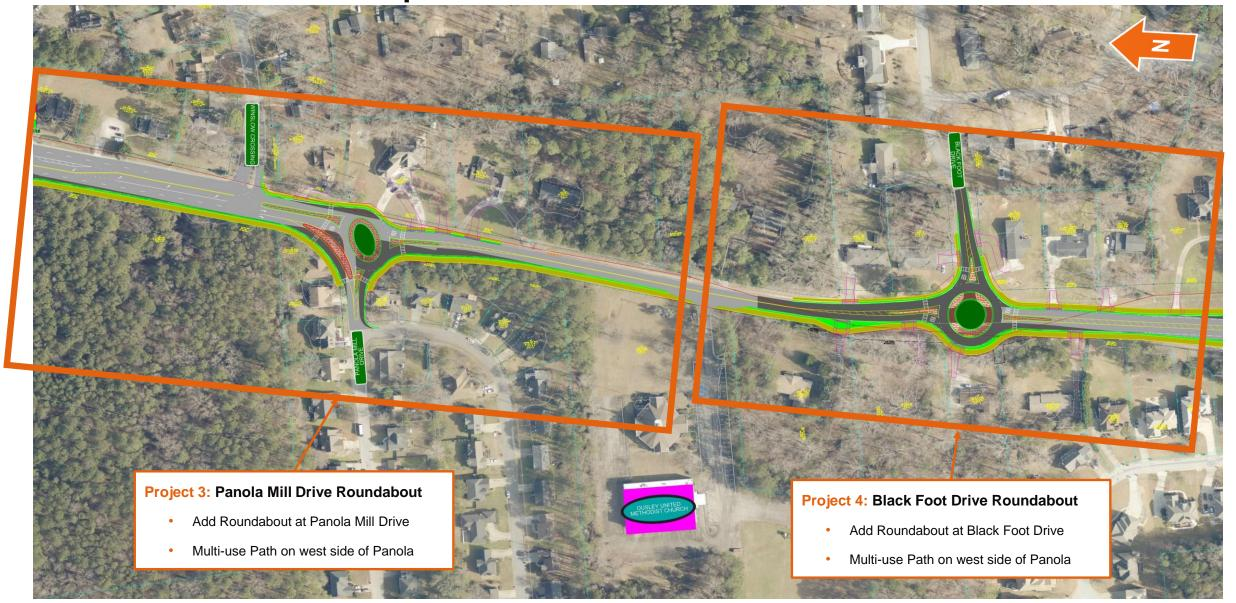
Recommendations: Minola Dr / Fairington Rd to Thompson Mill Rd





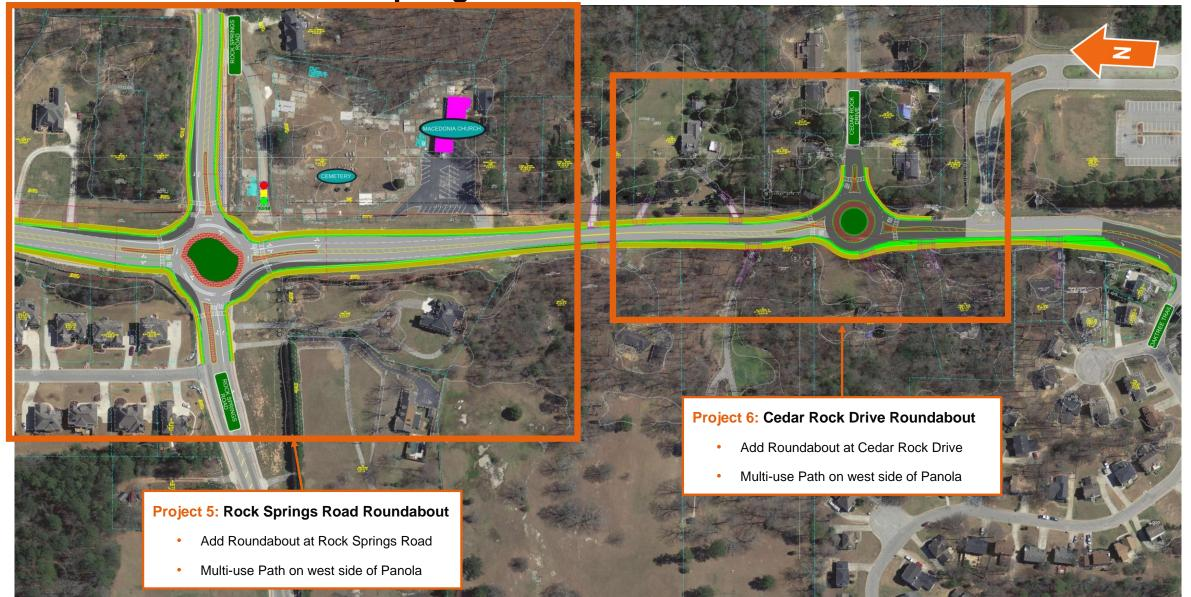
Recommendations: Thompson Mill Road to Black Foot Drive





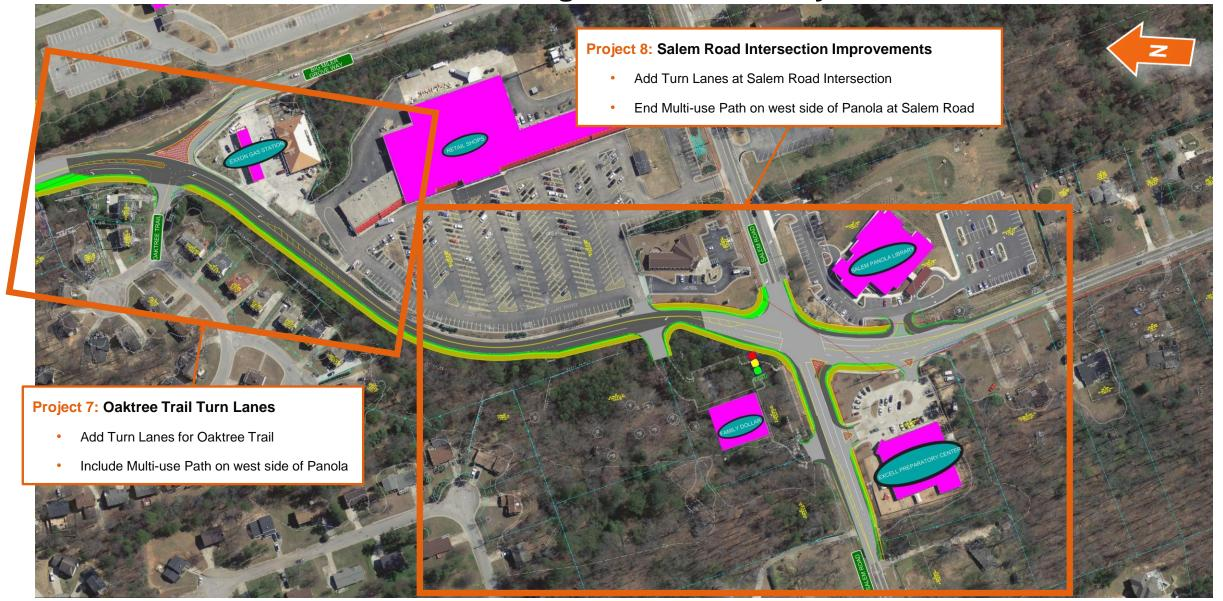
Recommendations: Rock Springs Road to Cedar Rock Drive





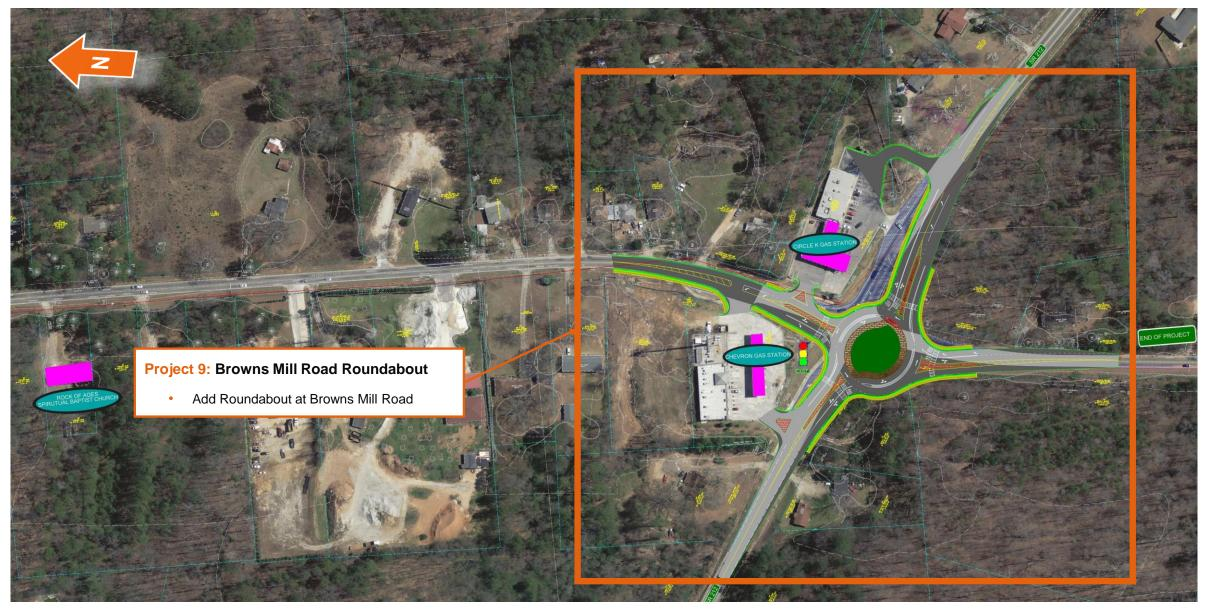
Recommendations: Oaktree Trail / Big Miller Grove Way to Salem Rd





Recommendations: Brown's Mill Road / SR 212



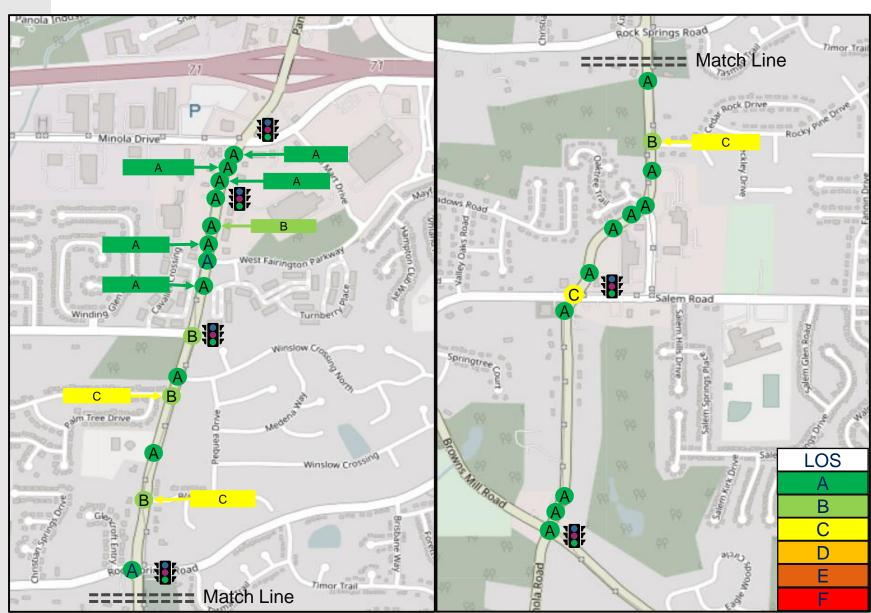


© Arcadis 2023 10 July 2023 11



Operational Improvement

Open Year (2027) PM Level of Service (LOS) along Panola Road



© Arcadis 2023 6 July 2023 6 July 2023 12



Recommended Project Priority

Project Priority	Project Description	Project Cost	Benefit / Cost Ratio	Notes
High Priority				
1	Project 1: Median Improvements & W. Fairington Signal	\$3,916,607	14.4	Projects could be combined into one project
2	Project 2: Thompson Mill Road Intersection Improvements	\$720,907	12.1	
Medium Priorit	у			
3	Project 5: Rock Springs Drive Roundabout	\$2,014,610	7.7	
4	Project 3: Panola Mill Drive Roundabout	\$2,058,228	6.5	
5	Project 9: Brown's Mill Road Roundabout	\$2,534,817	5.3	Possibly eligible for State/Federal funding
6	Project 6: Cedar Rock Drive Roundabout	\$1,649,350	2.6	
Low Priority				
7	Project 7: Oaktree Trail Turn Lane Improvements	\$1,148,874	1.0	Suggest not to proceed with these projects at this time
8	Project 8: Salem Road Intersection Improvements	\$2,473,475	0.7	
9	Project 4: Black Foot Drive Roundabout	\$1,845,370	(0.4)	

© Arcadis 2023 26 June 2023 26 June 2023 27 Table 2023 27 Table 2023 27 Table 2023 26 June 2023 27 Table 2023 27 Table 2023 28 Table 2023 27 Table 2023 28 T





Contact us



Matt McDow

Contract Manager

matt.mcdow@arcadis.com



Travis Williams

Senior Project Manager

travis.williams@arcadis.com